



### Contents

Background	1
Overview	1
Final design	2
Key project benefits	4
Consultation interactions	4
Feedback channels used	4
Community feedback and the outcomes	5
Next steps	10
Stay informed	10

#### Copyright

This publication is protected by the Copyright Act 1968.

© The State of Queensland, February 2023.

Compiled and published by the Queensland Department of Transport and Main Roads.

#### Licence



The material in this work is licensed by the Department of Transport and Main Roads under a Creative Commons Attribution 4.0 International licence (CC BY 4.0), with the exception of:

- the Queensland Coat of Arms
- this department's logo
- any third party material
- any material protected by a trademark, and
- any images and/or photographs.

More information on the CC BY licence is set out as follows:

- Creative Commons website-www.creativecommons.org
- Attribution 4.0 international (CC BY 4.0)—https://creativecommons.org/licenses/by/4.0/

#### Third party copyright

Third party material that is not licensed under a Creative Commons licence is referenced within this document:

all photographs, graphics, images and maps

Wherever a third party holds copyright in this material, the copyright remains with that party. Their permission may be required to use the material. Please contact them directly.

#### **Attribution**

The CC BY licence is a standard form licence agreement that allows you to copy and redistribute the material in any medium or format, as well as remix, transform, and build upon the material, on the condition that you provide a link to the licence, you indicate if changes were made, and you attribute the material as follows:

© State of Queensland (Department of Transport and Main Roads), Cleveland–Redland Bay Road, Anita Street to Magnolia Parade. Consultation Summary Report, February 2023, is licensed under CC BY 4.0

Enquiries about the use of any material in this publication can be sent to the department at: copyright@tmr.qld.gov.au

#### Disclaimer

While every care has been taken in preparing this publication, to the extent permitted by law, the State of Queensland accepts no responsibility and disclaims all liability (including without limitation, liability in negligence) for all expenses, losses (including direct and indirect loss), damages and costs incurred as a result of decisions or actions taken as a result of any data, information, statement or advice, expressed or implied, contained within. To the best of our knowledge, the content was correct at the time of publishing.

# 6=0=3

### Interpreter and accessibility services

If you need an interpreter, call the Translating and Interpreting Service on **13 14 50** and have them contact Transport and Main Roads on 13 23 80.

If you are deaf, hard of hearing or have difficulty speaking, contact us through the National Relay Service:

- TTY users phone 13 36 77, then ask for 13 23 80.
- Speak-and-listen users phone 1300 555 727, then ask for 13 23 80.
- Internet relay users connect to the National Relay Service and then ask for 13 23 80.

# Background

TMR is undertaking a \$110 million package of works to upgrade Cleveland Redland Bay Road.

#### This includes:

- already completed works along key sections of Cleveland Redland Bay Road
- upgrading the Anita Street intersection
- duplicating Cleveland Redland Bay Road from Anita Street to Magnolia Parade
- safety improvements at various intersections, including Serpentine Creek Road
- future planning at the Boundary Road roundabout and Cleveland Redland Bay Road (Anita Street to Giles Road) corridor.

### Overview

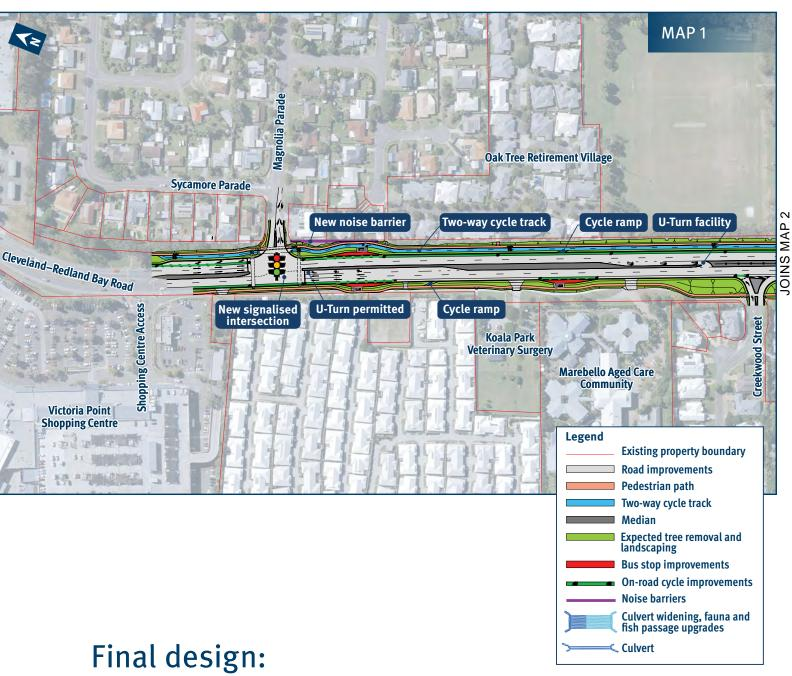
The purpose of consultation for the duplication of Cleveland–Redland Bay Road, from Anita Street to Magnolia Parade, Victoria Point is to raise awareness of the proposed concept design and for the community to have input into the project.

Consultation with the community commenced in May 2021, which included the distribution of a project fact sheet to local businesses and residents along the project corridor and surrounding areas. The project team also met with potentially affected landowners and businesses within the project area. Broader community consultation on the proposed design took place between May and June 2021. Four community information sessions were held at Victoria Point Shopping Centre, Victoria Point. Further feedback was received by TMR via telephone, post, email and an online survey.

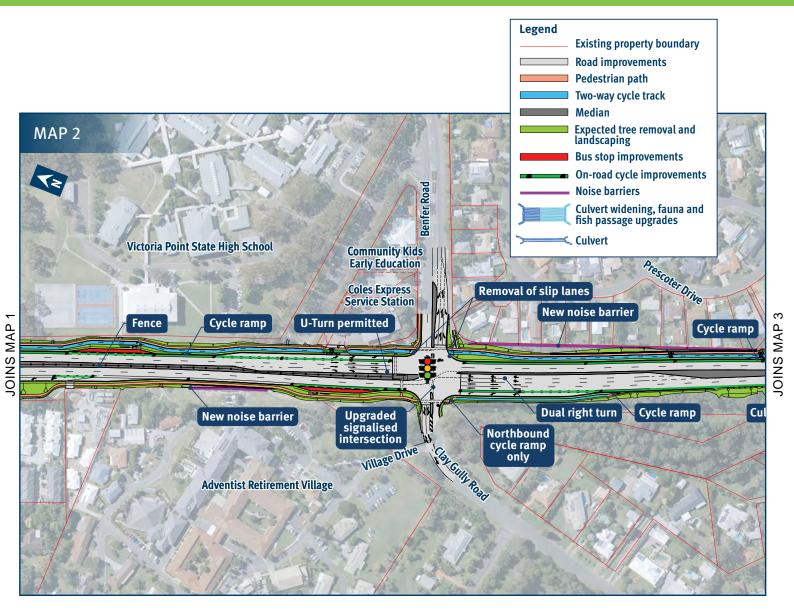
### How opportunities to provide feedback were promoted

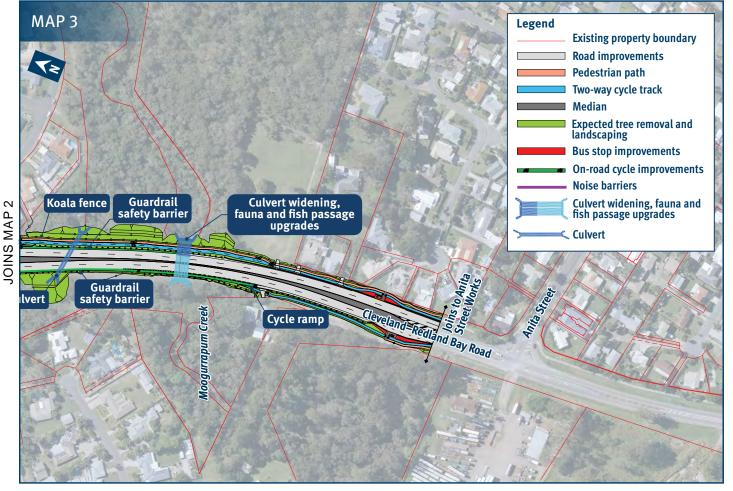
- Distribution of a project fact sheet with the proposed design to more than 3,200 addresses.
- Project specific online survey.
- Phone calls and face-to-face meetings with affected landowners, environmental groups and local businesses.
- Social media posts to target local community and surrounding areas and targeted email notifications.
- A project-specific webpage including a project phone number and email address.

To align with COVID-19 directions from Queensland Health, the Queensland Government endorsed safety measures, including social distancing and limiting non-essential face-to-face contact with external stakeholders. TMR continued community consultation via existing online channels.



Final design:
Cleveland-Redland Bay Road
Anita Street to Magnolia Parade





# Key project benefits

Benefits of the proposed Cleveland-Redland Bay Road upgrade (Anita Street to Magnolia Parade) include:

- · improved safety
- · increased capacity
- · improved network efficiency
- increased traffic flow
- · reduced peak hour congestion
- · reduced interchange queuing
- · reduced travel times
- active transport improvements
- better road access.

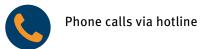
### Consultation interactions

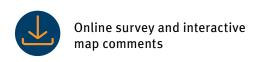


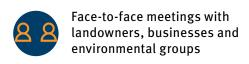


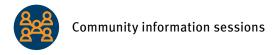
### Feedback channels used











# Community feedback and the outcomes

Community feedback has provided valuable input into how people use Cleveland–Redland Bay Road and the surrounding side streets within the project area. While TMR received a variety of comments and feedback on the project concept design, the key points received are listed below.

### Design

### **Transit lanes**

### Comment summary

- Does this design include a transit lane?
- Will T2 lanes be installed?

#### Outcome

General traffic lanes are needed to ensure the project will reduce congestion for motorists and cater for
expected future traffic volumes along Cleveland–Redland Bay Road. As such, T2 lanes are not considered
suitable for this location.

# Slip lanes

### Comment summary

- I'm not happy with the slip lanes being removed.
- Removing the slip lanes is a really good idea for safety.

- It is the primary position of TMR's Road Safety Policy that slip lanes should be avoided. The policy recognises that crossing slip lanes are problematic for some vulnerable road users including those with disabilities. This aligns with TMR's vision and purpose of creating a single integrated transport network accessible to everyone.
- The existing slip lanes at the Benfer Road intersection would have resulted in additional unnecessary conflict points for people walking and riding bikes. As such, the preference is to remove the slip lanes at this intersection for consistency and flow for people walking and riding bikes.
- However, in acknowledging the volume of traffic that utilises this intersection, TMR has made improvements
  to its operational capacity. These improvements include dual right-turn lanes into Benfer Road (northbound),
  while extensions of left and right-turn lanes on multiple legs have been made to ensure these changes meet
  current and future traffic demands.

### **Environmental**

### Noise

### Comment summary

• Noise will be an issue, will there be noise barriers?

#### Outcome

A noise survey assessment has been completed as part of the design development. Respective property
owners have been contacted where any noise mitigation or noise barriers have been identified as part of the
project scope. TMR will continue to work with property owners in these locations.

### Fauna

### Comment summary

Will there be any wildlife movement structures installed?

#### Outcome

- As part of the project, fauna fencing will be installed along Cleveland-Redland Bay Road in the area surrounding Moogurrapum Creek.
- In recognition of the importance of the habitat areas either side of Cleveland–Redland Bay Road, a fauna ledge within the existing Moogurrapum Creek culverts will be provided as part of the project to allow smaller animals to safely cross Cleveland–Redland Bay Road.

### Flora

### Comment summary

There are a lot of birds in the area, will TMR be removing trees?

- The removal of some trees is required to allow for the road duplication and improvements to pedestrian and cycling (active transport) infrastructure.
- A tree survey and arboriculture assessments were completed to inform the design development and to minimise the impact to the environment.
- TMR will be providing environmental offsets as part of the project scope.

## **Creekwood Street (U-turn)**

### Comment summary

- Request for lights at Creekwood Street to assist residents access Cleveland-Redland Bay Road (southbound).
- Can a U-turn be put in at Creekwood Street?
- Move U-turn so Creekwood Street can use it or extend right turning lane at Benfer Road.

#### Outcome

- The access into and out of Creekwood Street will remain unchanged (left-in/left-out) for residents using Cleveland-Redland Bay Road to maintain safety and consistency with network operations.
- Relocating the U-turn facility between Creekwood Street and Benfer Road was not feasible due to site
  constraints, capacity impacts and safety concerns, including proximity to the Benfer Road signalised right
  turn lanes and northbound bus stop on Cleveland-Redland Bay Road.
- An additional U-turn facility is being installed at the new Magnolia Parade traffic signals to assist local connectivity.

# Magnolia Parade (traffic signals)

### Comment summary

- There are too many lights on Cleveland-Redland Bay Road, not supportive of these.
- I do not support the signal lights being installed, request a roundabout instead at both Magnolia Parade and Anita Street.
- Traffic lights are essential at Magnolia Parade.

- The installation of traffic signals at Magnolia Parade are essential to assist with local connectivity for the large urban area to the east of Cleveland-Redland Bay Road.
- Providing traffic signals at this intersection will also assists with safety for pedestrians, bike riders and access to bus stops.

# Additional issues

### Red light cameras and speed limits

### Comment summary

- Will red light cameras be installed?
- Cleveland-Redland Bay Road speed limit should be 6okm/h.

#### Outcome

- Red light cameras will not initially be installed as part of the project.
- The speed limits on Cleveland-Redland Bay Road will remain the same with a 6okm/h speed limit between Magnolia Parade and Benfer Road, before increasing to 7okm/h south of Benfer Road and continuing through Anita Street.
- However, TMR continually monitors the operation and safety of the road network, including traffic signals and speed limits.

### Construction coordination

### **Comment summary**

Coordinate other road works in the area.

#### Outcome

 TMR is aware that there are extensive road works surrounding the project area. Every effort is made to coordinate works between projects, contractors and other Government Agencies.

### **Bus stops**

### Comment summary

• Consolidate the two northbound bus stops, they're too close to each other. Is this being considered?

- These bus stops will not be relocated or consolidated as part of the project as they play an important role in providing accessible and safe public transport for local residents and the Victoria Point State High School.
- The project will include bus indents at all bus stops within the project area to allow buses to pick-up and drop-off passengers safely without impacting traffic movement on Cleveland-Redland Bay Road.

# Additional issues

### Other

### **Comment summary**

- Keep improving the roads, stop decreasing the speed limits as it just clogs traffic.
- Make sure the light signals are all in synchronisation.

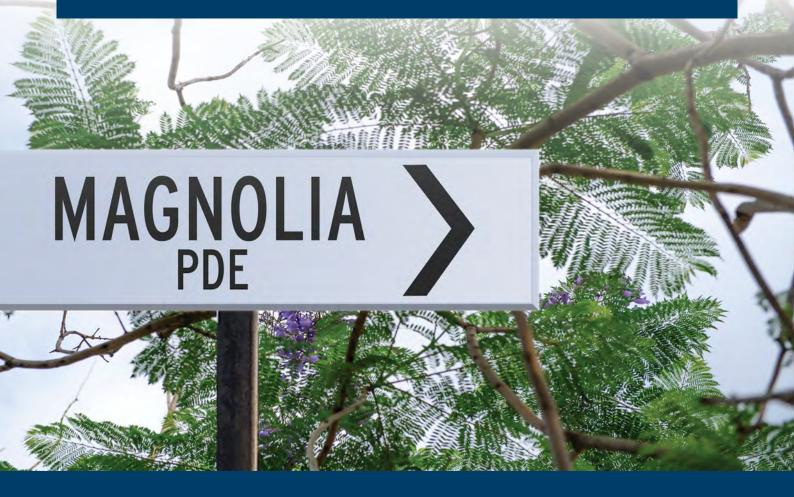
- TMR constantly monitors traffic signal operations and speed limits. Factors affecting light signalisation
  include road design, traffic demand (including public transport and freight vehicles), pedestrian and cycling
  demand. TMR aims to optimise signal timing and speed limits to minimise delay and wait times for all road
  users.
- Further information regarding the traffic signal coordination can be found by following the link below to the TMR website: <a href="https://www.tmr.qld.gov.au/Travel-and-transport/Road-and-traffic-info/Traffic-Signals-Information">https://www.tmr.qld.gov.au/Travel-and-transport/Road-and-traffic-info/Traffic-Signals-Information</a>

# **Next steps**

Construction commenced in late 2021 with vegetation clearing along Cleveland–Redland Bay Road. Public utility relocation works are underway and scheduled to be completed in early 2023. Major construction works are scheduled to start in early 2023.

### Cleveland Redland Bay Road upgrade projects:

- Works along key sections of Cleveland Redland Bay Road (completed).
- The upgraded Anita Street intersection (completed).
- Duplicating Cleveland Redland Bay Road from Anita Street to Magnolia Parade (works underway).
- Safety improvements at various intersections, including Serpentine Creek Road (works underway).
- Future planning at the Boundary Road roundabout and Cleveland Redland Bay Road (Anita Street to Giles Road) (planning underway).



# Stay informed

TMR will keep the community up to date as the project progresses. To stay informed, email the Project Team at metropolitanregion@tmr.qld.gov.au or call 3066 4338 during business hours.